PLOTS 1 AND 2 VANTAGE STEADING

FORDELL ESTATE, HILLEND, DUNFERMLINE, FIFE, KY11 7EY



Inverkeithing and only a five minute drive from Duloch Park (the eastern expansion of Dunfermline). Inverkeithing is a fabulous commuter link for those travelling by road or rail to north and south of the Forth Bridges and provides fast access to the central belt of Scotland being positioned five minutes from the motorway network (M90) together with being situated just a twenty minute drive from Edinburgh airport.

Vantage Steading provides a taste of the rural idyll yet local amenities at Duloch Park include two large supermarkets (Tesco and Aldi) and a small shopping area. The nearby 'Fife Leisure Park' contains a cinema, gym, bowling alley, other leisure facilities and restaurants. Three primary schools serve the area - Masterton, Duloch and Carnegie Primaries. The campus of Duloch Primary school contains a large public library, café, gym, several halls used for sports and community classes.

The Ferrytoll park and ride (at Inverkeithing) also provides, free easy parking and access to Edinburgh including Edinburgh Airport.

Vantage Steading offers the best of both worlds, rural scenery and easy commuter access'.





























picture your ideal home here with wide open country views and nestled in a hamlet of similarly styled homes. The setting is ideal for raising a family or for escaping the bustle of the city.

THE SITE

The site comprises a mix of derelict and dilapidated farm buildings of varying age and construction. Planning in Principle is granted to create two dwellings, one on each plot on offer.

The clients are prepared to clear the site, subject to terms.

If the clients clear the site, all the sandstone from the demolition will be retained on site and split 50/50 between the two plots, if so desired, for use (in part) in construction of the dwellings.

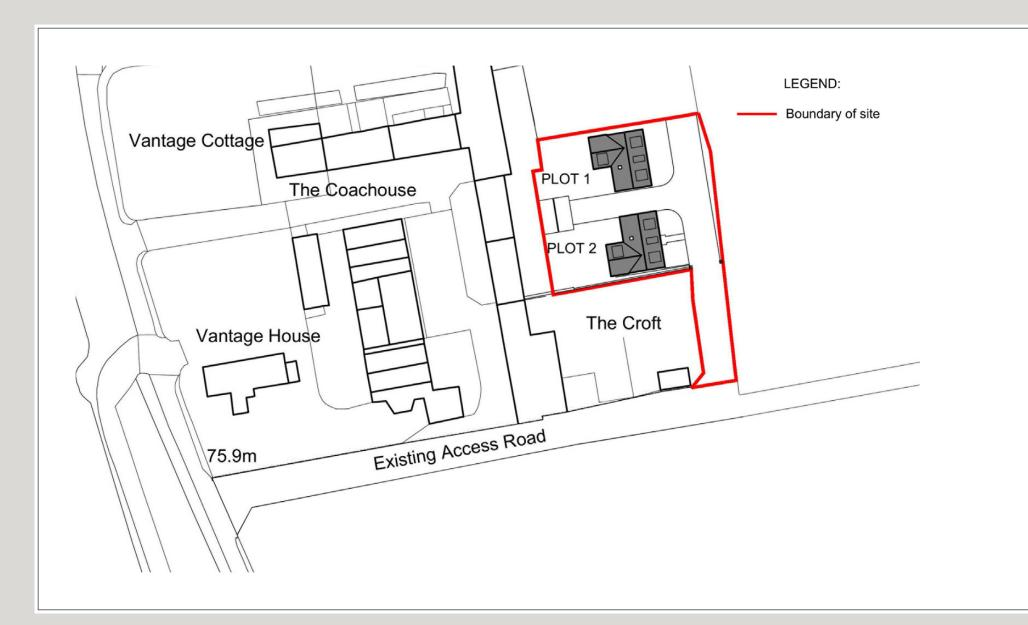
The northern part of the site is occupied by an open barn, the southern part of the site is occupied by three buildings, two of which form an L-shaped building and which were originally constructed of stone but the majority of both have since been removed and replaced over time with a mix of modern brick and timber as building repairs. Only one main stonewall remains in situ, running east to west, which represents the party wall between two of these remaining buildings. The other is a modern building that is supported by timber/tree trunks along its southern elevation. Reference to the block plan will indicate the boundaries.

PLANNING

Planning in principle has been approved.

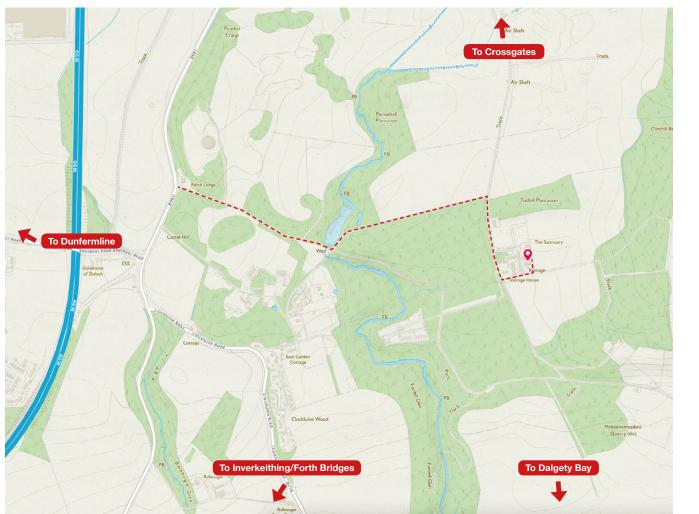
SERVICES

Electricity and water.









DIRECTIONS

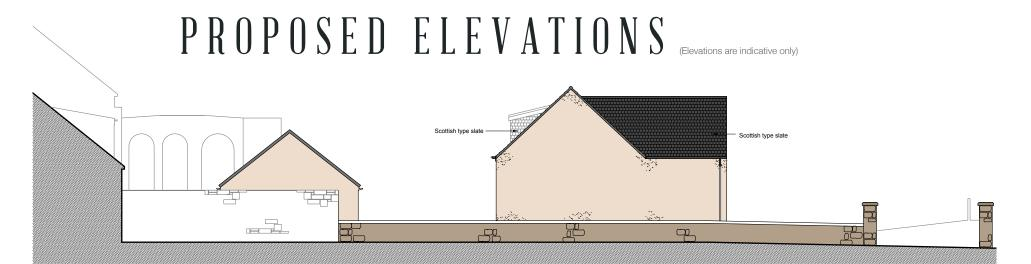
To view the plots, just drive between the stone pillars where the 'For Sale' sign is for about 200-300 yards to a crossroads.

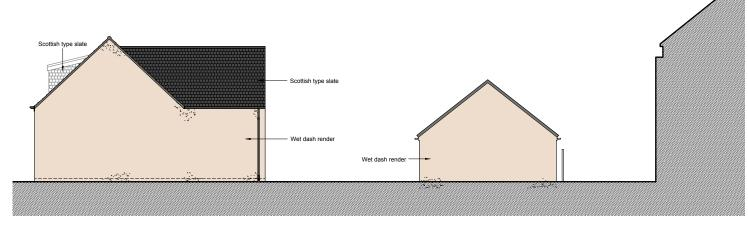
Take the left up the hill and follow the road for about another 300 yards. The road turns to the right, follow this past the houses on your left and take the last lane on your left before the road gets really rough.

Follow this road turns into a track until you get to the two farm gates. The plots are to your left.

Walk up the grassy lane, with the large farm shed at the top.

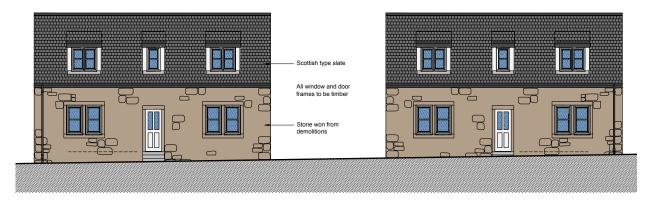
It's all that area within the fence, with the other dilapidated stone buildings.

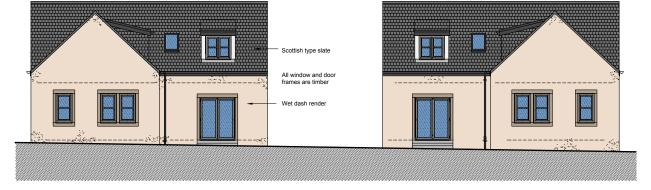




SOUTH (SIDE) ELEVATION

NORTH (SIDE) ELEVATION





WEST (REAR) ELEVATION



SOUTH ELEVATION - PLOT 1

EAST (FRONT) ELEVATION









Solicitors & Estate Agents

Tel. 01383 660 570 www.mcewanfraserlegal.co.uk info@mcewanfraserlegal.co.uk



Disclaimer: The copyright for all photographs, floorplans, graphics, written copy and images belongs to McEwan Fraser Legal and use by others or transfer to third parties is forbidden without our express consent in writing. Prospective purchasers are advised to have their interest noted through their solicitor as soon as possible in order that they may be informed in the event of an early closing date being set for the receipt of offers. These particulars do not form part of any offer and all statements and photographs contained herein are for illustrative purposes and are not guaranteed or warranted. Buyers must satisfy themselves for the accuracy and authenticity of the brochure and should always visit the property to satisfy themselves of the property's suitability and obtain in writing via their solicitor what's included with the property including any land. The dimensions provided may include, or exclude, recesses intrusions and fitted furniture. Any measurements provided are for quide purposes only and have been taken by electronic device at the widest point. Any reference to alterations to, or use of, any part of the property does not mean that any necessary planning, building regulations or other consent has been obtained. A buyer must find out by inspection or in other ways that all information is correct. None of the appliances/services stated or shown in this brochure have been tested by ourselves and none are warranted by our seller or MFL.





JAYNE SMITH

Surveyor



Professional photography
AOIFE MCDONALD
Photographer



Layout graphics and design ALLY CLARK Designer