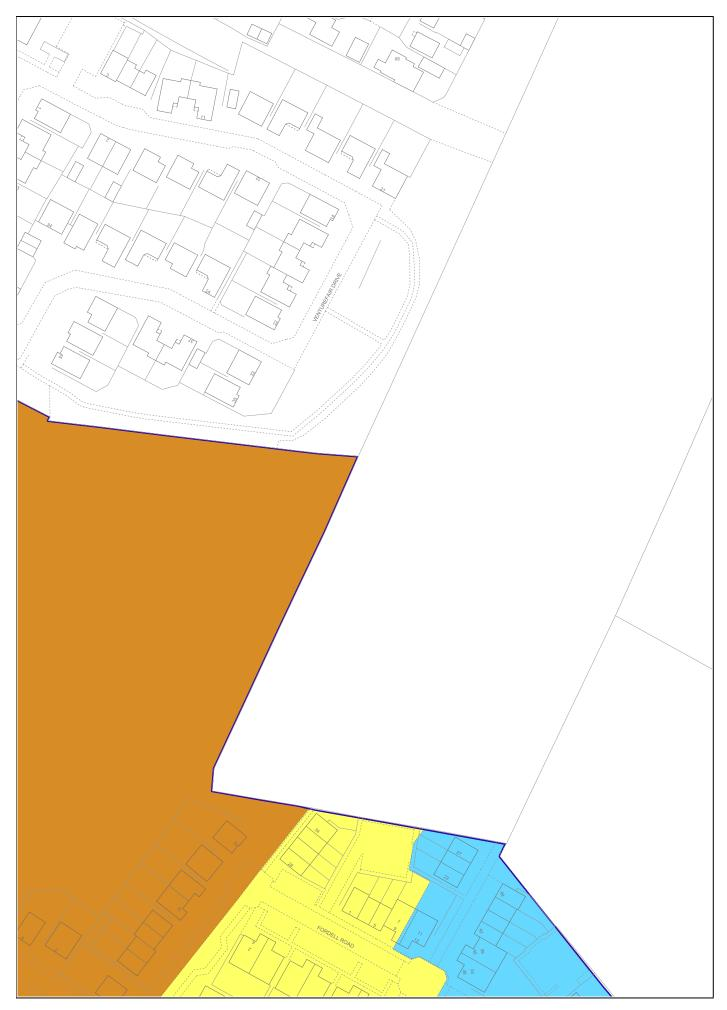

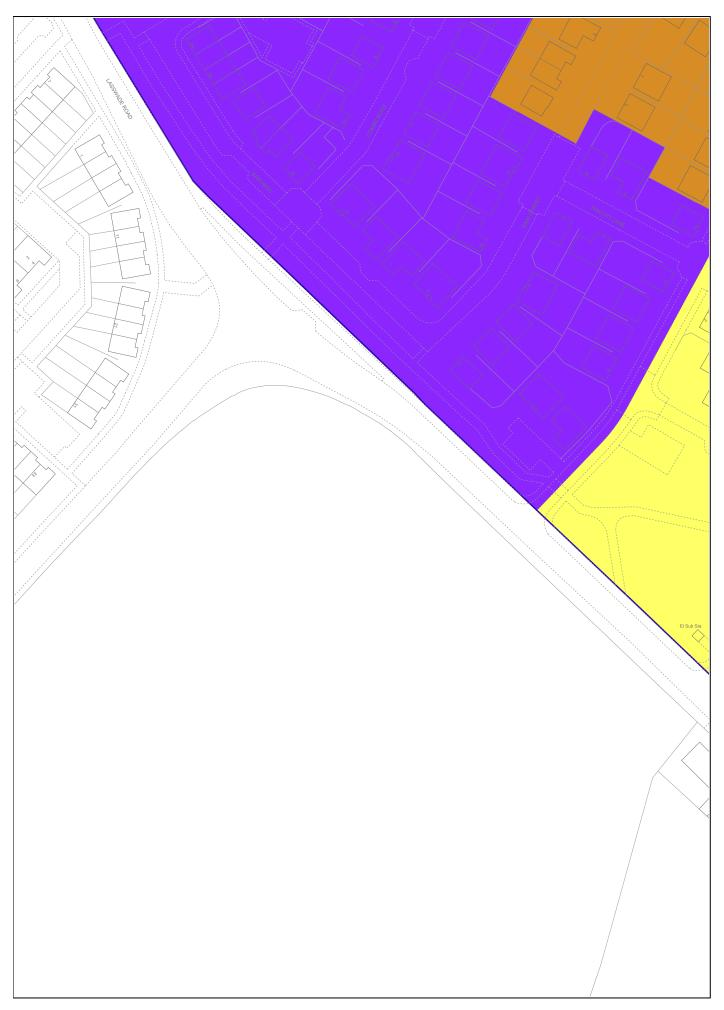
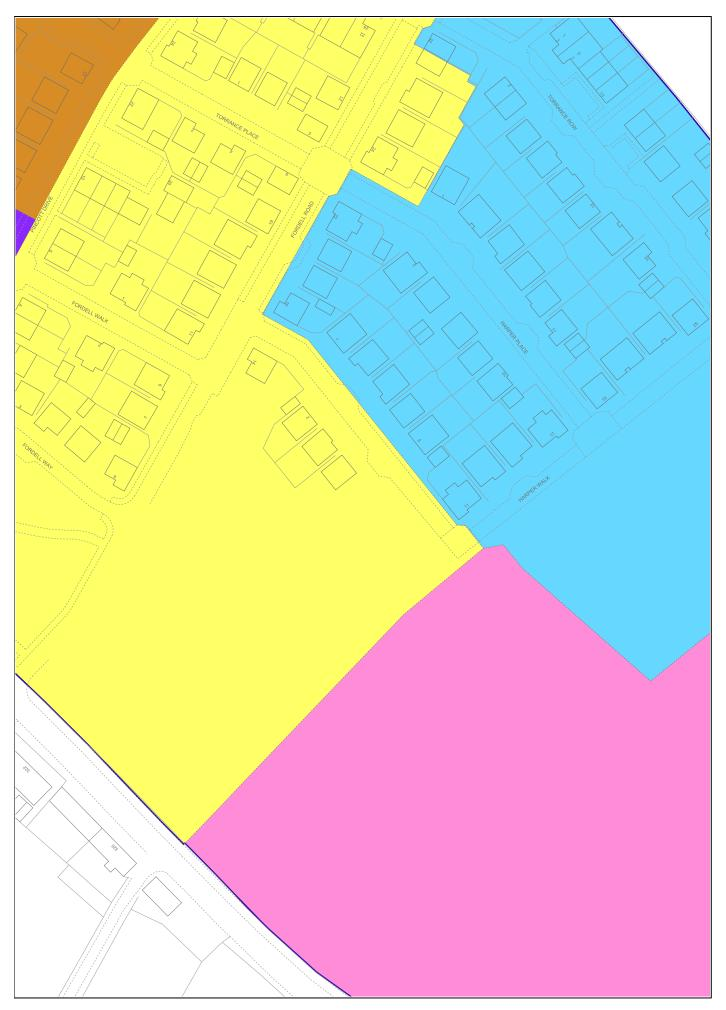
LAND REGISTER OF SCOTLAND		Version date	TITLE NUMBER	
		07/03/2024	MID245853	
N T		NATIONAL GRID IG/NORTHING	50m	
220002 007000			Survey Scale	Print Scale
328882, 667996		1:1250	1:1250 @ A4	
ROWN COPYRIG	exception to copyright, the o	13/03/2024 with the authority of Ordnance Surve copy must not be copied without prior permission of This extract may contain Ordnance Survey feature	of the copyright owner. OS Licence no AC00	
7			AN NIN A	V. / W / N/

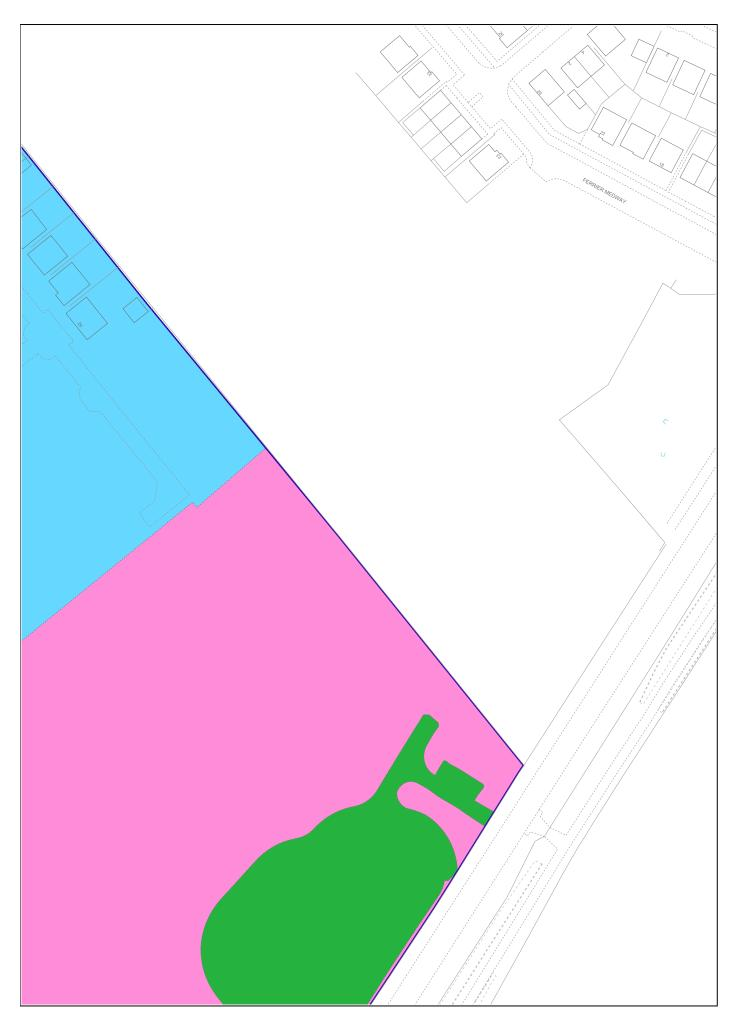




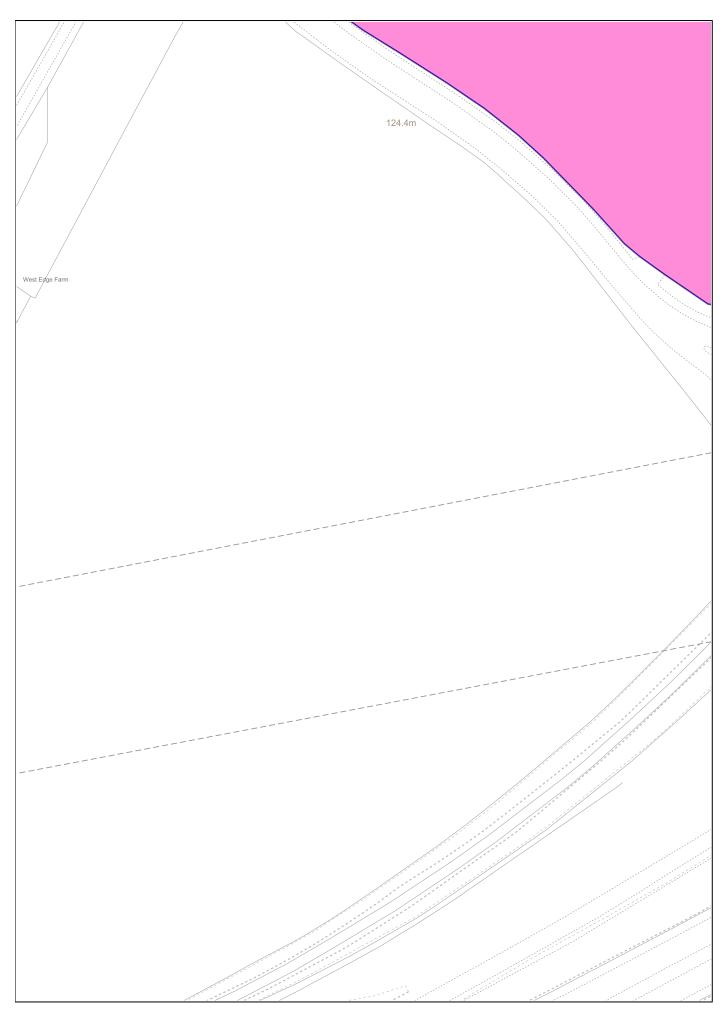


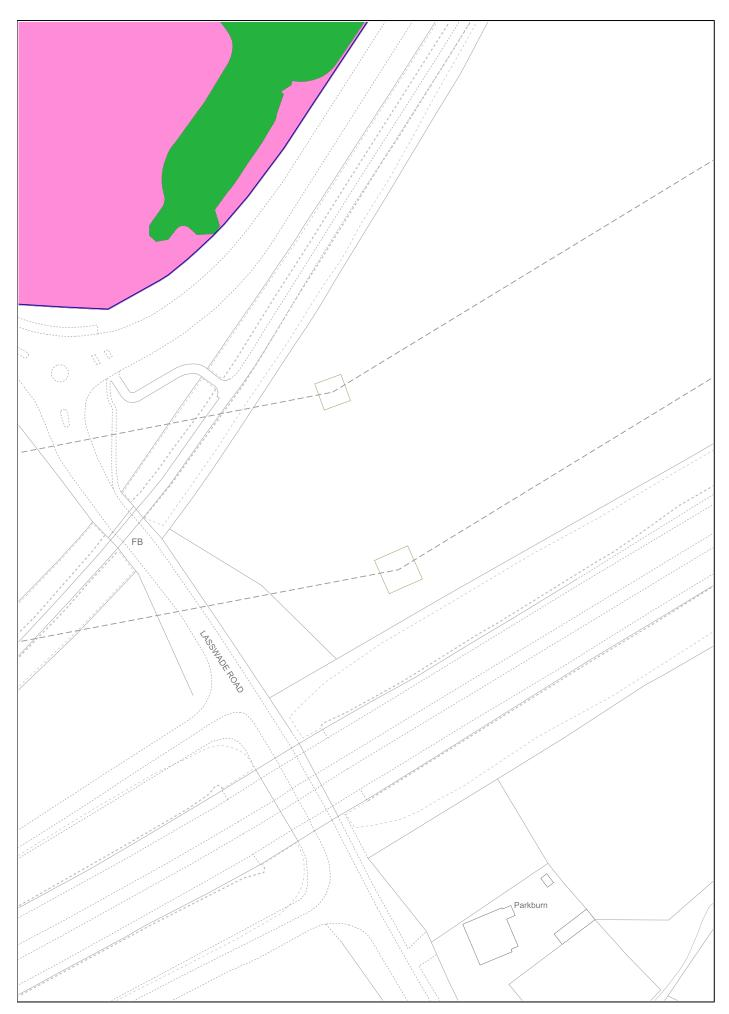












MID245853 Page 9 of 9