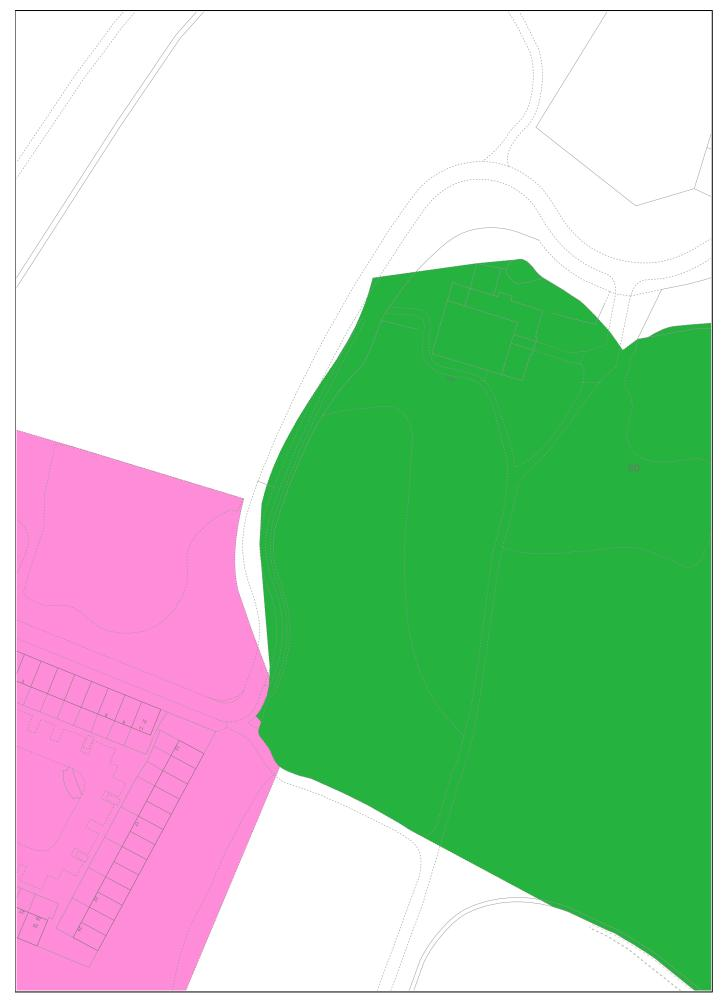
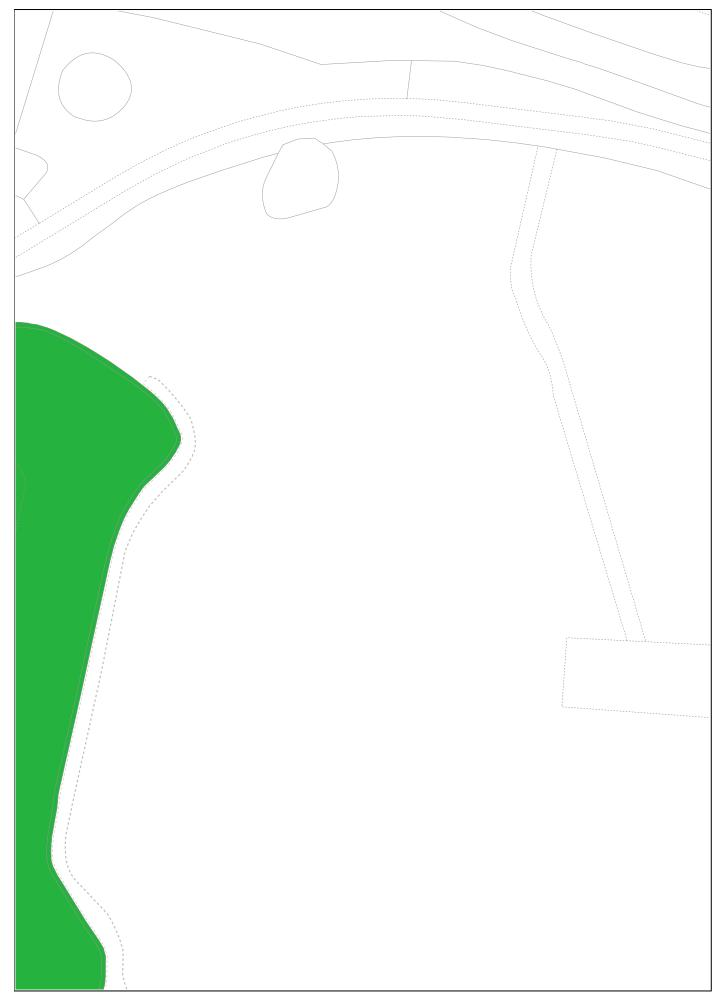
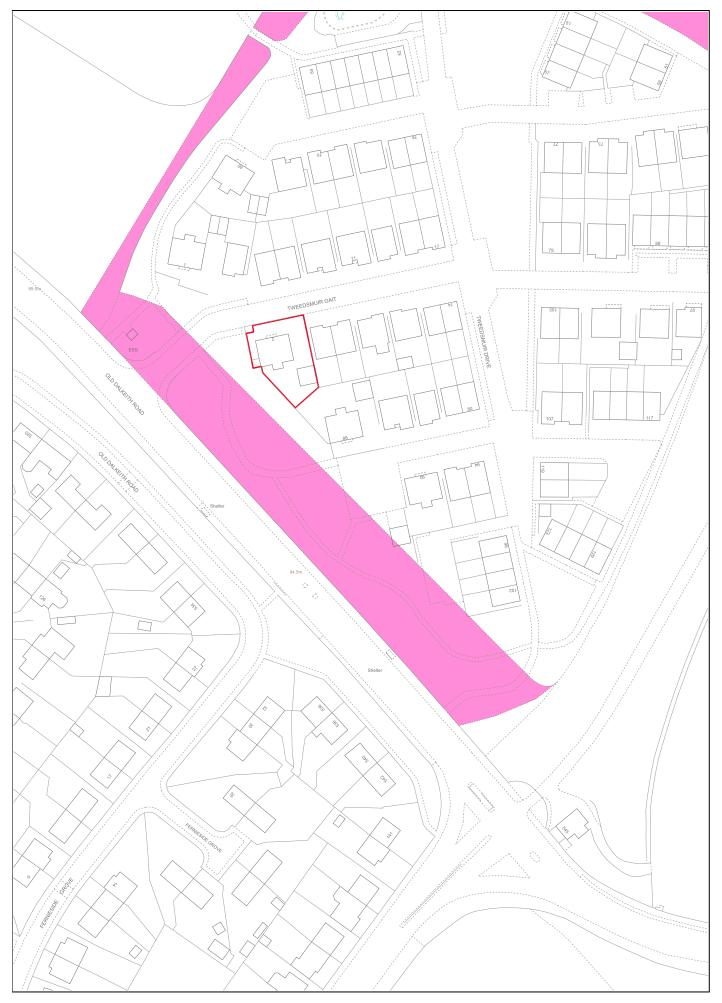
LAND REGISTER OF SCOTLAND		Version date	TITLE NUMBER	
		28/02/2024 MID205		05327
		NATIONAL GRID IG/NORTHING	50m	
329677, 669631		0624	Survey Scale	Print Scale
		1:1250	1:1250 @ A4	
CROWN COPYRIGHT © This copy has been produced on 28/02/2024 with the authority of Ordnance Survey under Section 47 of the Copyright and Patents Act 1988. Unless there is a relevant exception to copyright, the copied without prior permission of the copyright owner. OS Licence no AC0000820447.				
	HT © This copy has been produced on exception to copyright, the c	128/02/2024 with the authority of Ordnance Survey popy must not be copied without prior permission of This extract may contain Ordnance Survey features	under Section 47 of the Copyright and Pate the copyright owner. OS Licence no Accos is captured at other scales.	ents Act 1988. Unless there is a relevant 0820447.
		Balancing Pond		



MID205327 Page 2 of 6




MID205327 Page 3 of 6



MID205327 Page 4 of 6





MID205327 Page 6 of 6