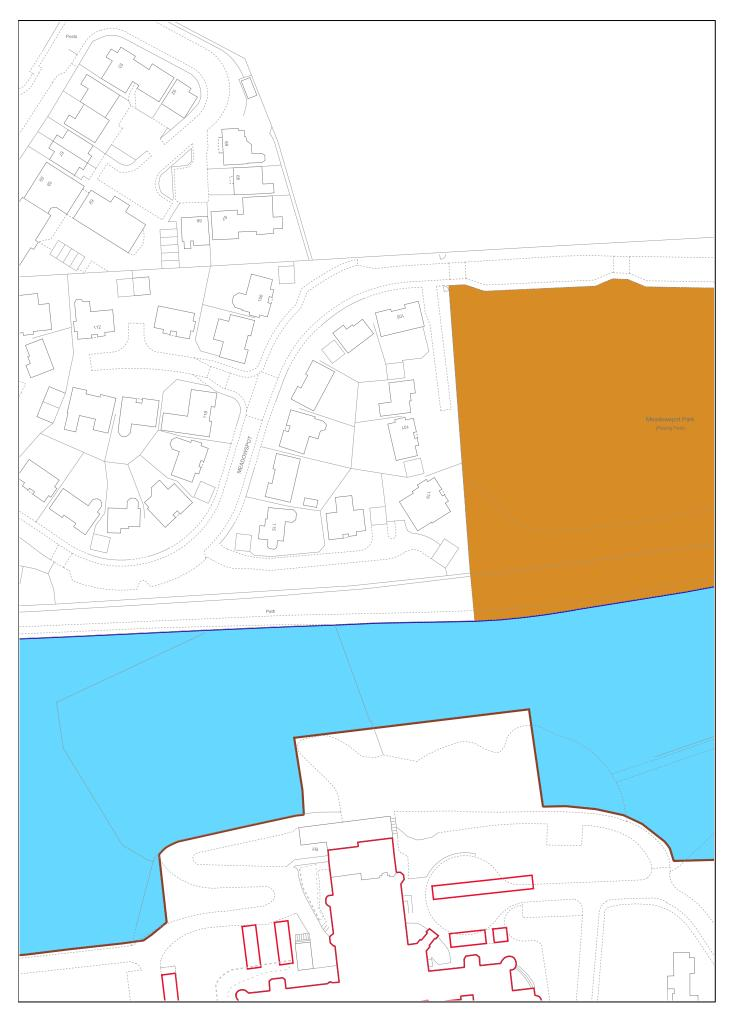
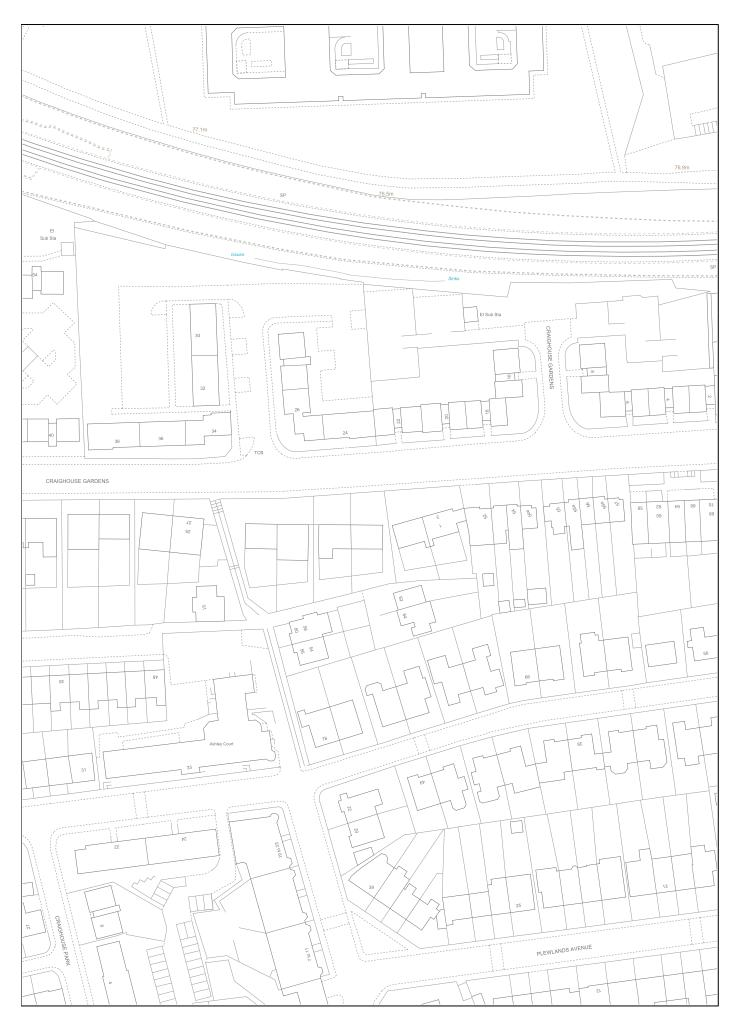
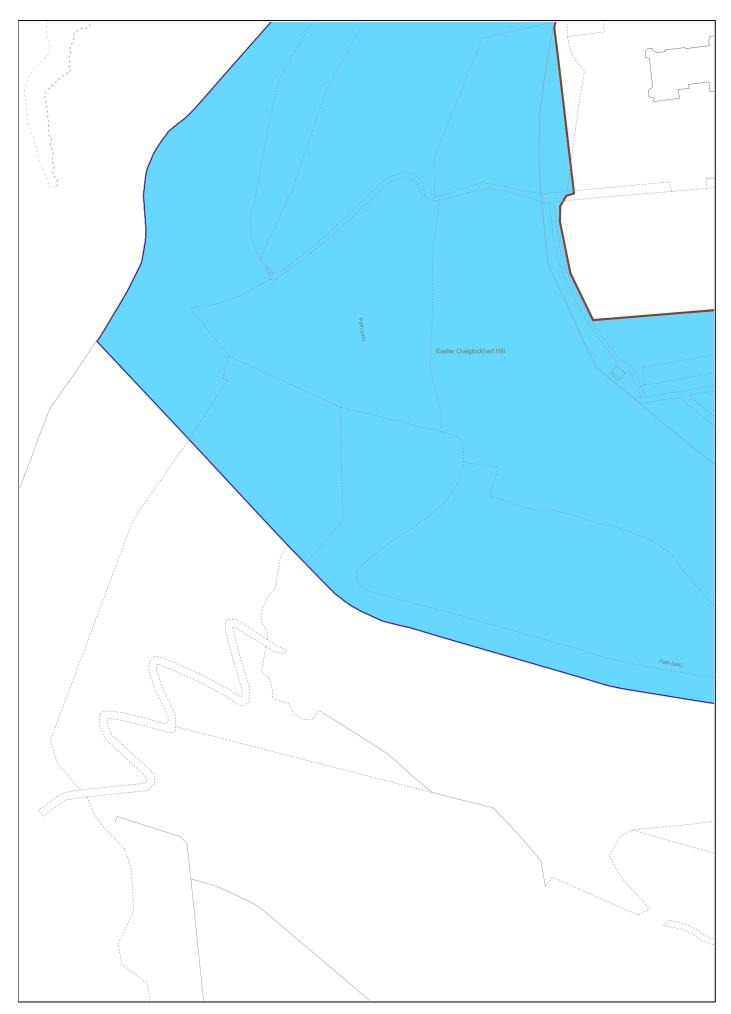
TITLE NUMBER Version date LAND REGISTER OF SCOTLAND MID224036 20/06/2023 **BRITISH NATIONAL GRID** 50m **EASTING/NORTHING** Survey Scale Print Scale 323378, 670669 1:1250 1:1250 @ A4 CROWN COPYRIGHT © This copy has been produced on 11/08/2023 with the authority of Ordnance Survey under Section 47 of the Copyright and Patents Act 1988. Unless there is a relevant exception to copyright, the copy must not be copied without prior permission of the copyright owner. OS Licence no 100041182. This extract may contain Ordnance Survey features captured at other scales.

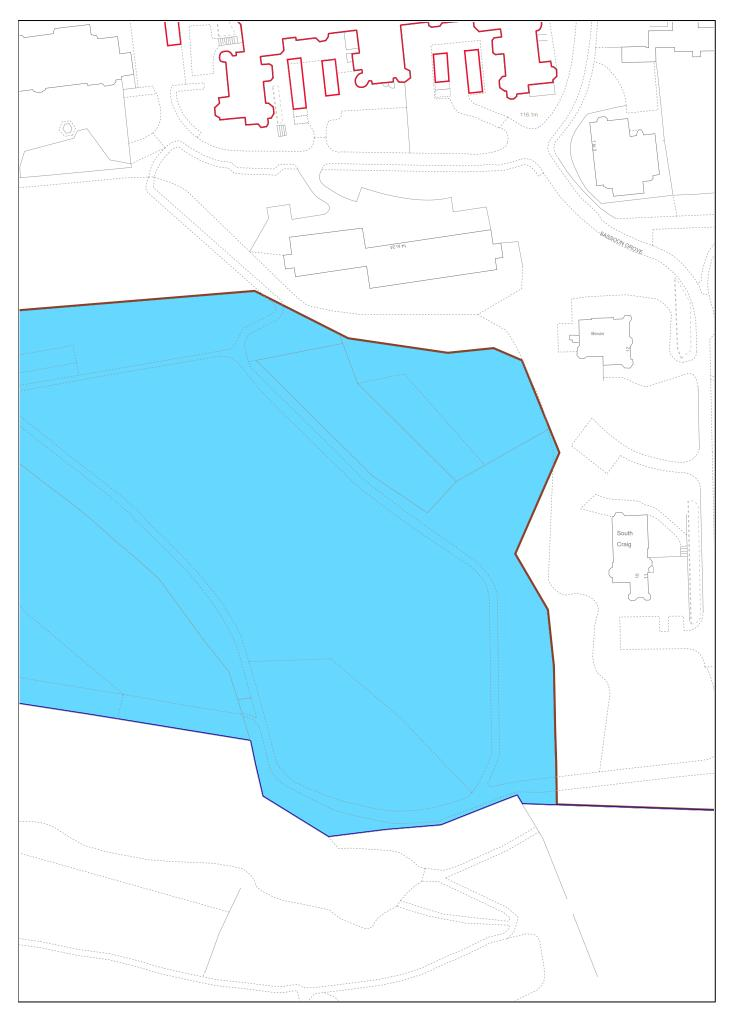


MID224036 Page 2 of 8









MID224036 Page 6 of 8

