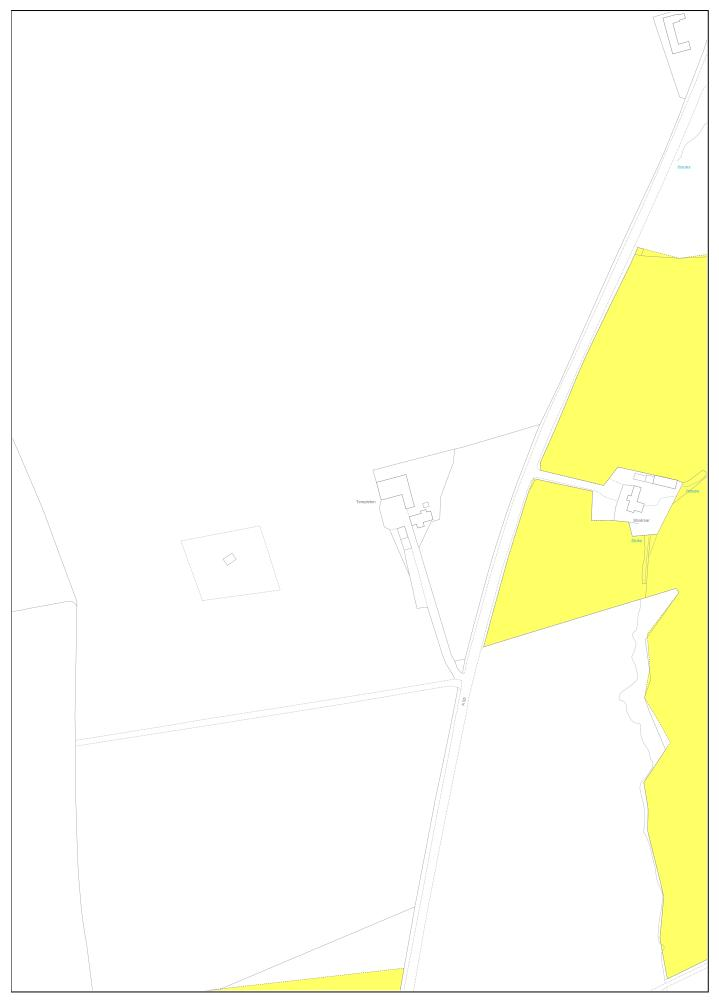
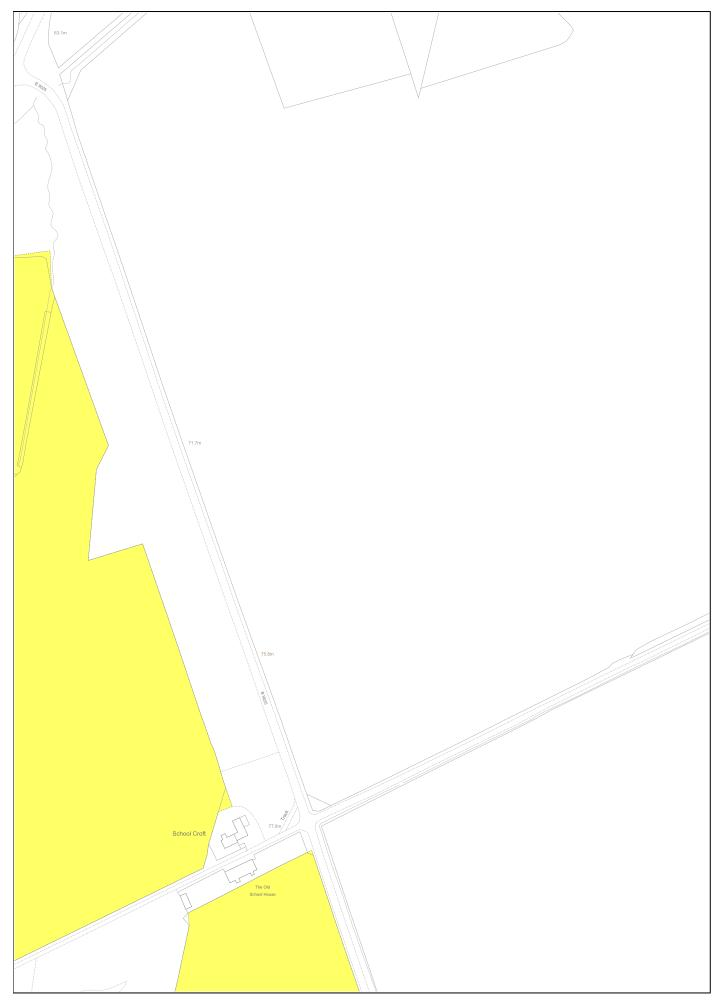
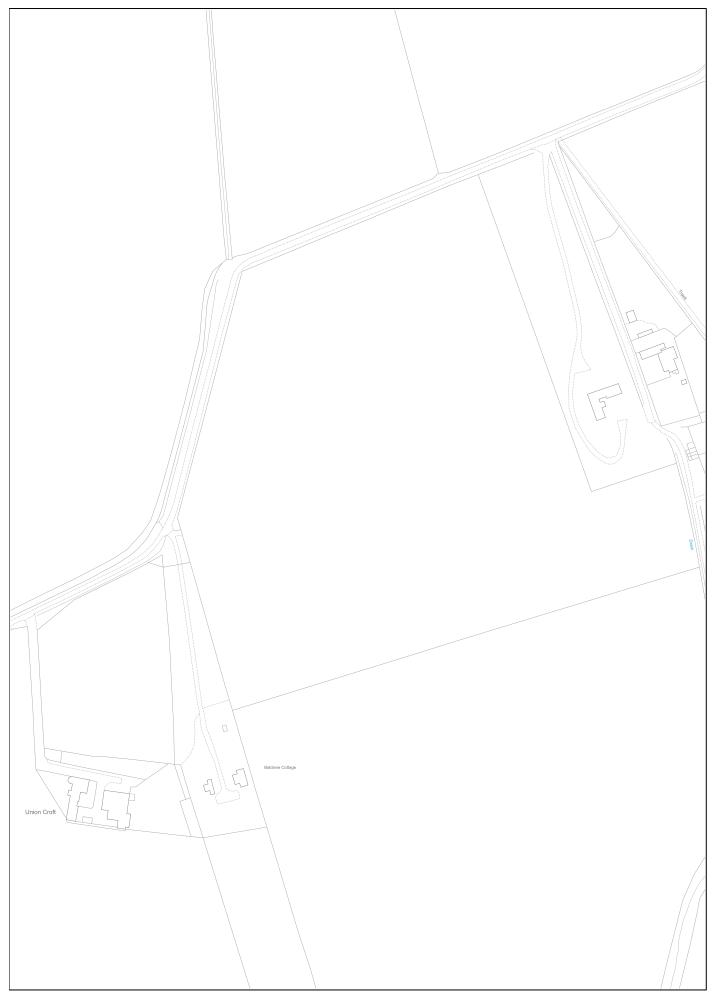
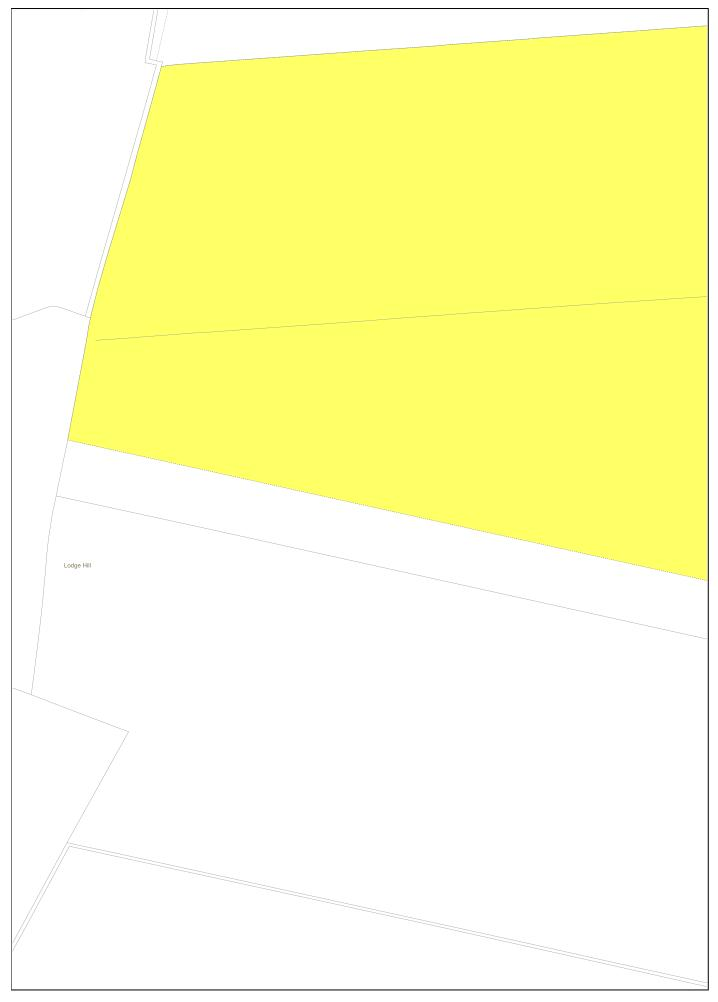
LAND REGISTER OF SCOTLAND		Version date	TITLE NUMBER BNF739	
		08/12/2021		
A A A		NATIONAL GRID IG/NORTHING	100m	
361158 860644		Survey Scale	Print Scale	
361158, 860644			1:2500	1:2500 @ A4
CROWN COPYRIGHT © This copy has been produced on 22/02/2024 with the authority of Ordnance Survey under Section 47 of the Copyright and Patents Act 1988. Unless there is a relevant exception to copyright, the copy must not be copied without prior permission of the copyright owner. OS Licence no AC0000820447. This extract may contain Ordnance Survey features captured at other scales.				
				Structure

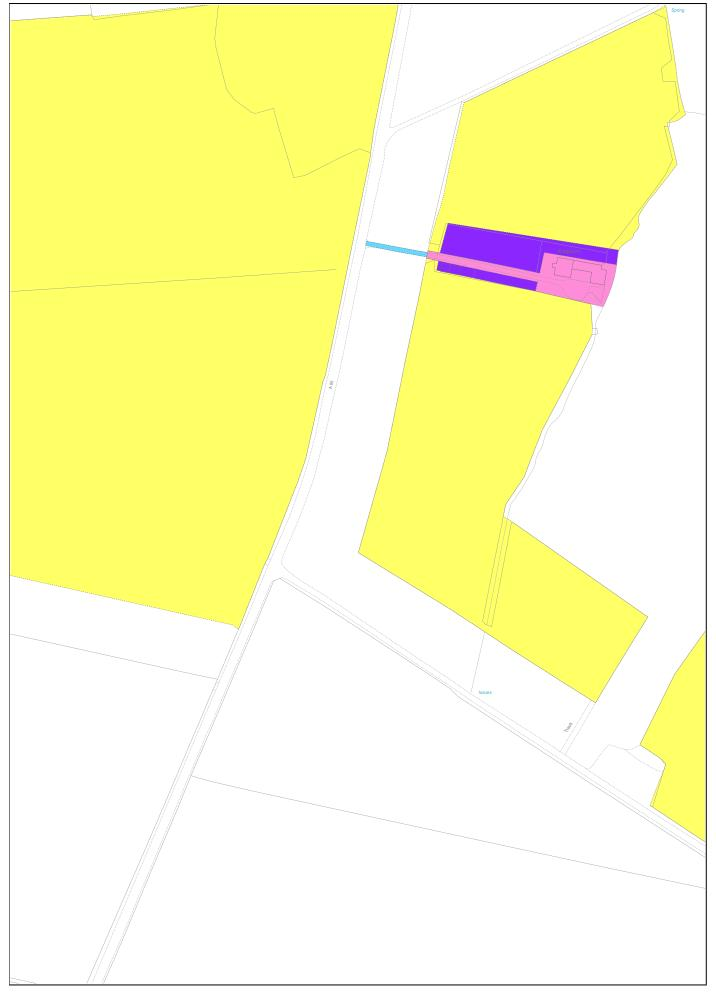


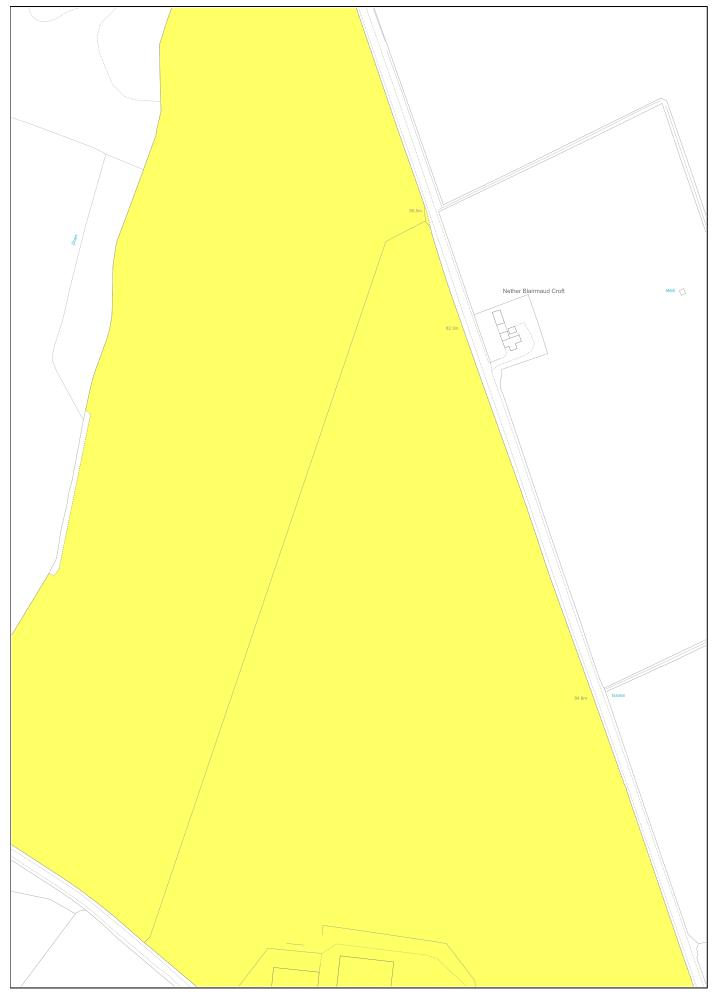


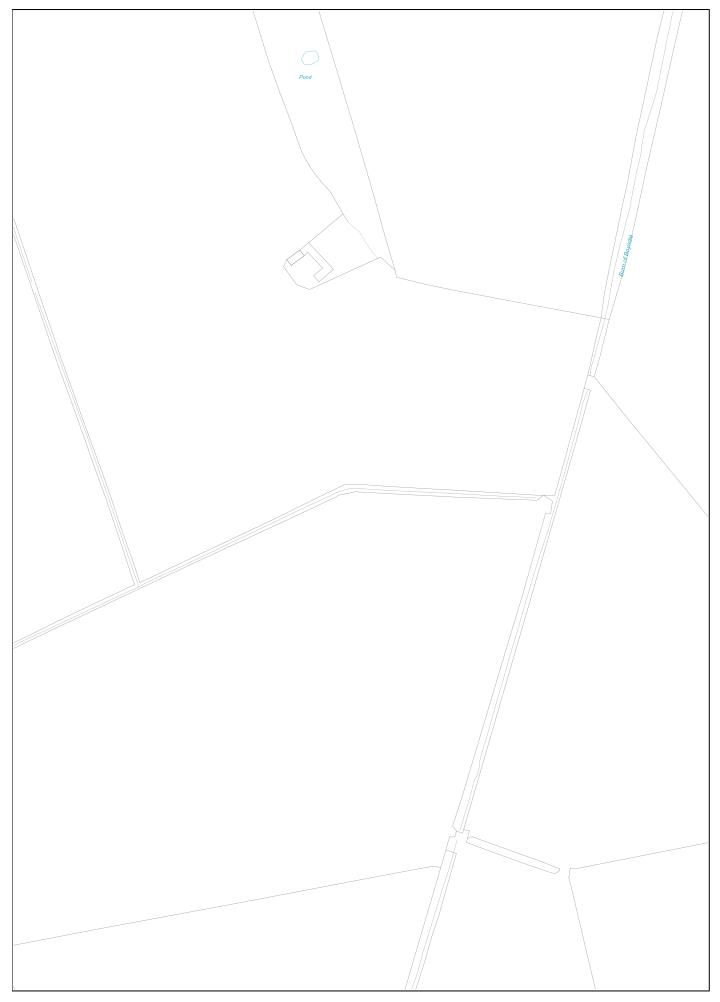
BNF739 Page 3 of 12

















BNF739 Page 11 of 12



