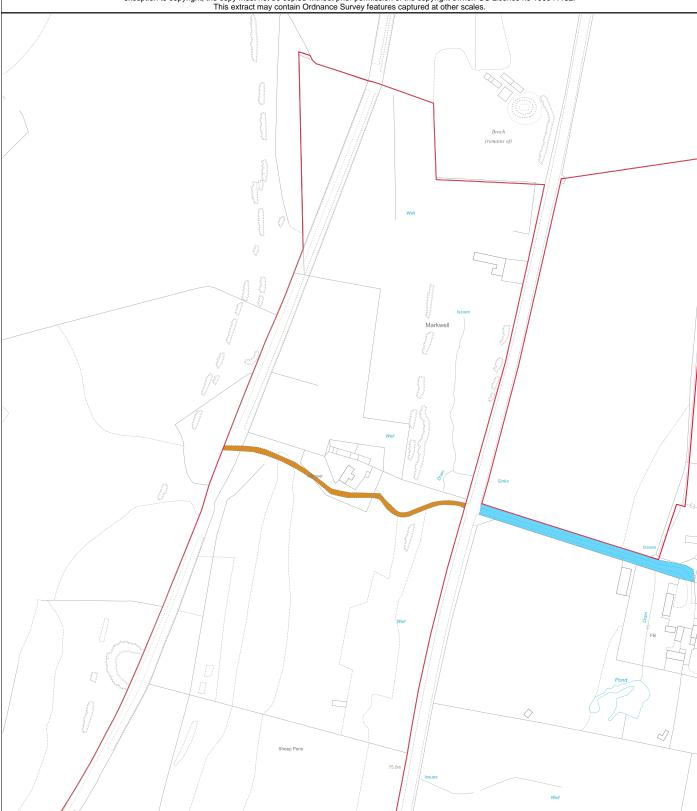
## 

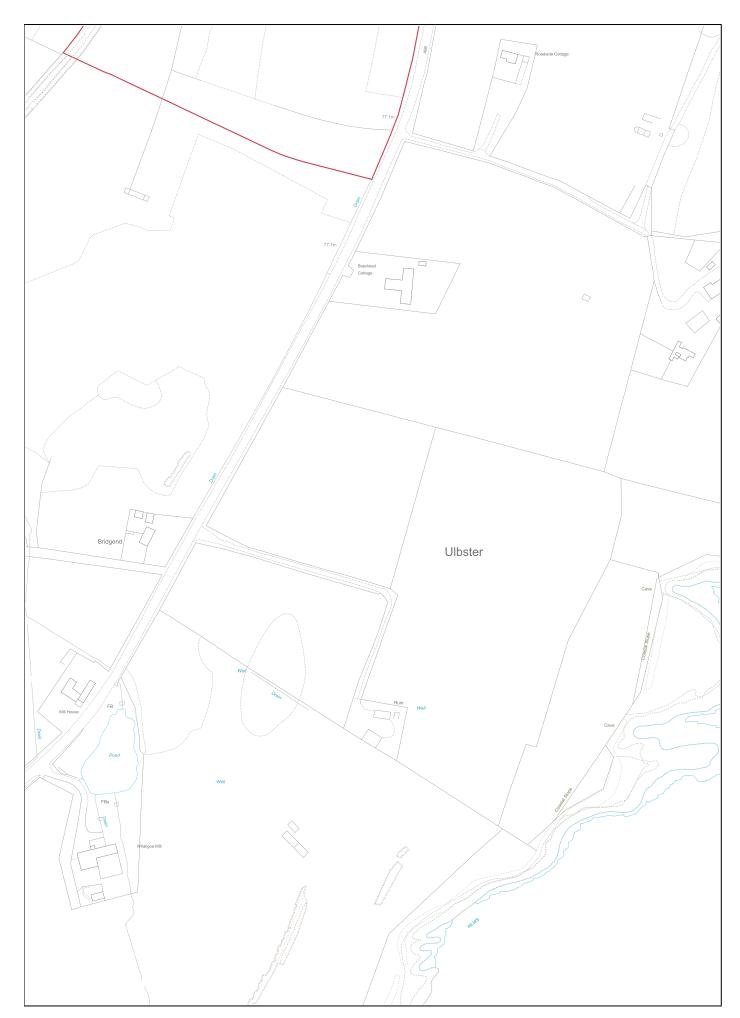
CROWN COPYRIGHT © This copy has been produced on 03/08/2022 with the authority of Ordnance Survey under Section 47 of the Copyright and Patents Act 1988. Unless there is a relevant exception to copyright, the copy must not be copied without prior permission of the copyright owner. OS Licence no 100041182.

This extract may contain Ordnance Survey features captured at other scales.

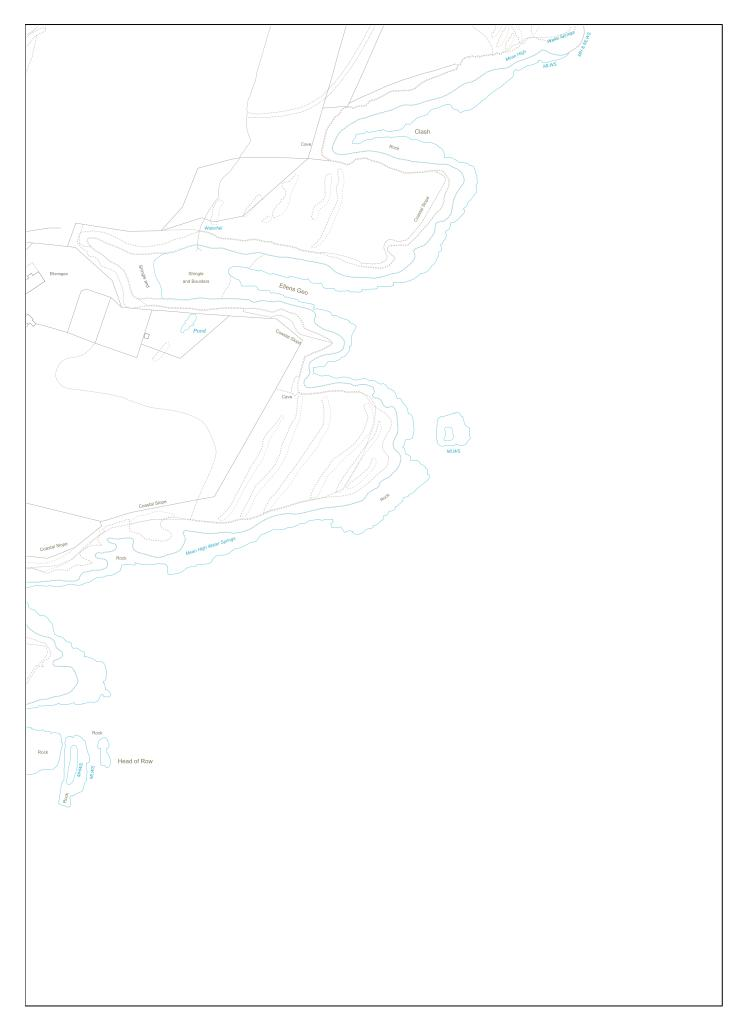




CTH6730 Page 2 of 4



CTH6730 Page 3 of 4



83	Version date	TITLE NUMBER	
LAND REGISTER OF SCOTLAND	03/08/2022	CTH6730	
N D D	BRITISH NATIONAL GRID EASTING/NORTHING	100m	
	332314, 941254	Survey Scale	Print Scale
		1:2500	1:2500 @ A2
CROWN COPYRIGHT © This copy has been produced on 03/08/2022 with the authority of Ordnance Survey under Section 47 of the Copyright and Patents Act 1988. Unless there is a relevant exception to copyright, the copy must not be copied without prior permission of the copyright owner. OS Licence no 100041182.  This extract may contain Ordnance Survey features captured at other scales.			

