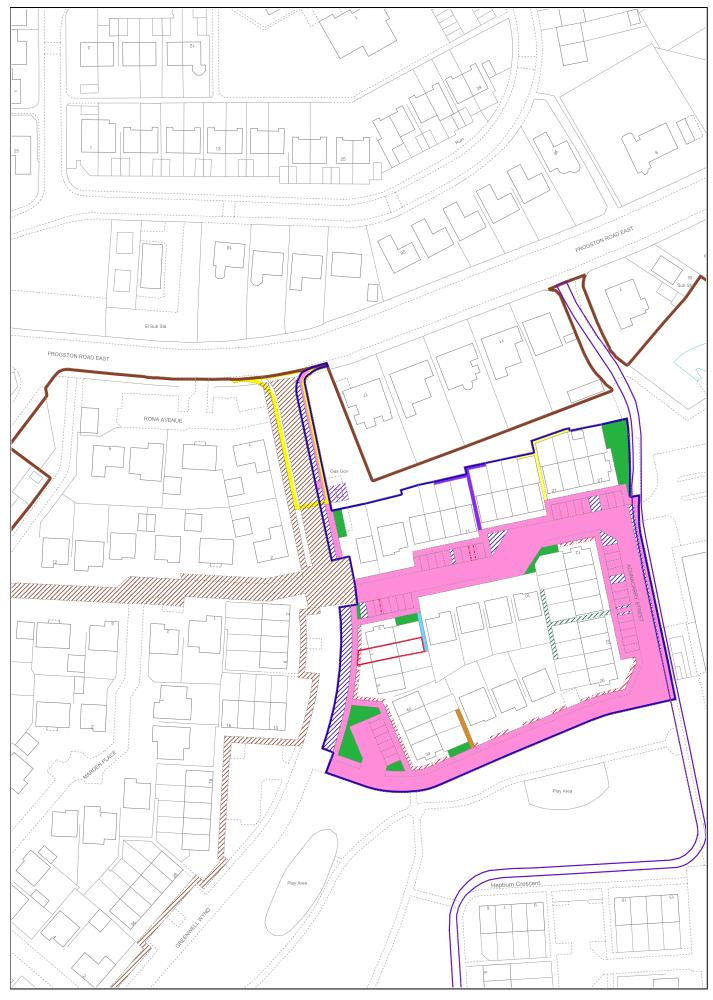
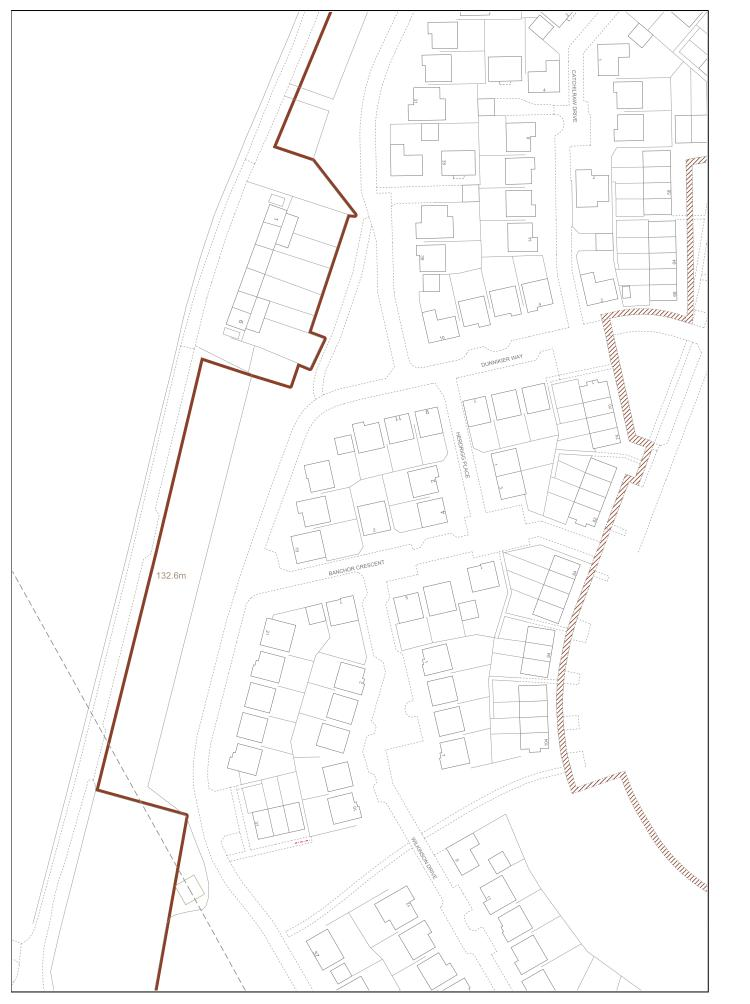
LAND REGISTER OF SCOTLAND		Version date	TITLE NUMBER	
		21/09/2022		
N N N N N N N N N N N N N N N N N N N		NATIONAL GRID IG/NORTHING	50m	
327214, 667891			Survey Scale	Print Scale
			1:1250	1:1250 @ A4
CROWN COPYRIGHT © This copy has been produced on 21/09/2022 with the authority of Ordnance Survey under Section 47 of the Copyright and Patents Act 1988. Unless there is a relevant exception to copyright, the copy must not be copied without prior permission of the copyright owner. OS Licence no 100041182. This extract may contain Ordnance Survey features captured at other scales.				
MORTONHALL PARK GARDENS				
			MO	RTONHALL PARK GARDENS
Sheller Sheller				
			131.4m	
				and the second s
				Contraction of the second seco
				development of the second seco
				Ben un
130.5m				
130.5m				
			/ \ / ``	
				\sim /////>



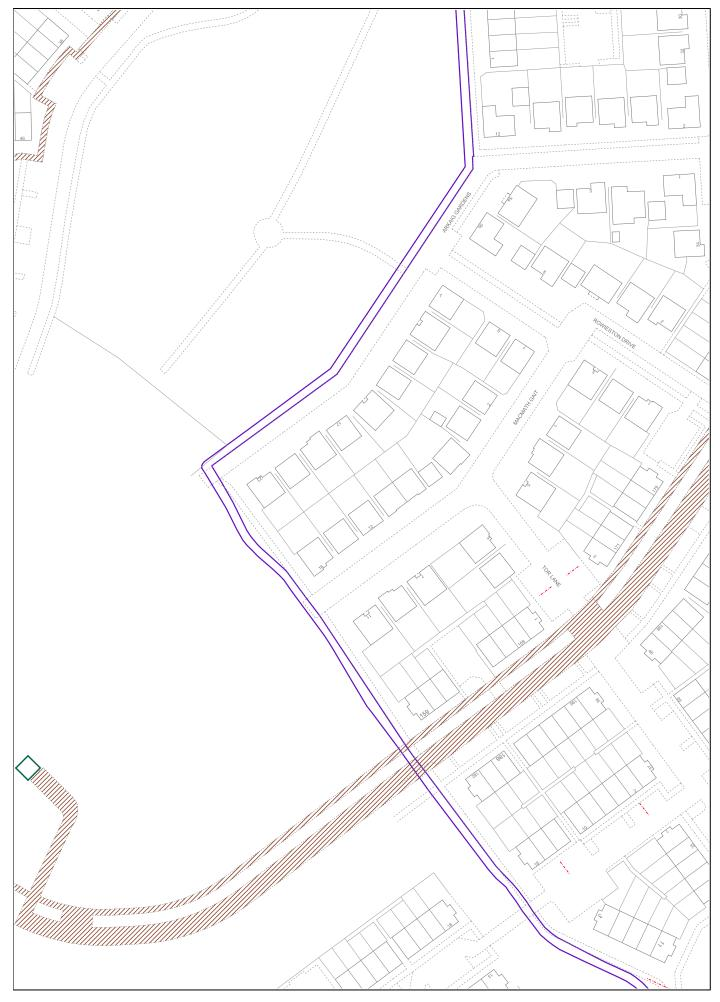
MID201704 Page 2 of 9



MID201704 Page 3 of 9



MID201704 Page 4 of 9





MID201704 Page 6 of 9



MID201704 Page 7 of 9



MID201704 Page 8 of 9



MID201704 Page 9 of 9